


Bike Course Information 2017

Basic Information

- Be cautious
- Be aware of debris on the roads
- Crew—know your location—use your ticker
- Err on the side of safety
- Watch traffic
- Be safe
- Have fun!
- Keep smiling!

COURSE ARROWS



RIGHT Turn on to Alii Drive at FIRST intersection



RIGHT TURN ONTO SOUTH POINT RD! __Miles Aprx 0.9 miles past MM 70.





1.7 MILES TO **SHARP LEFT** TURN ONTO KAMAOA RD.






End of Kamaoa Rd.—Right turn back onto Hwy. 11



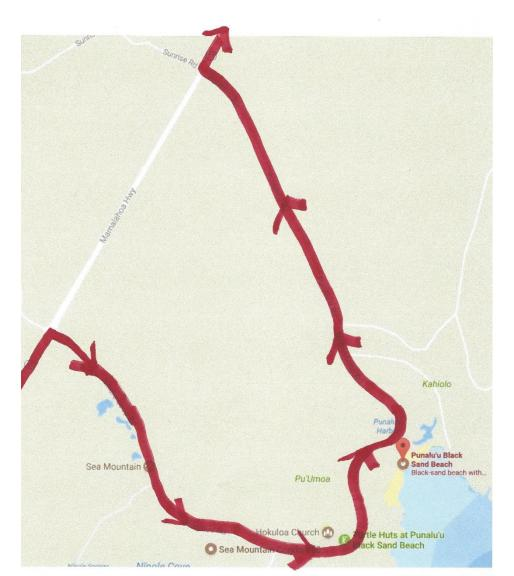
NOTICE: It is a stop sign! You must stop!



RIGHT turn to Punalu'u Black Sand Beach.



Punalu'u Loop-- Stay to left through the loop!!



RIGHT turn back onto Hwy. 11







Downhill to finish chute. Watch speed!





Google Earth View of the Day 1 Finish area, and Day 2 Start

